

**International Journal of Engineering & Technology** 

Website: www.sciencepubco.com/index.php/IJET

Research paper



# **Design and Development of Street Crack Detection**

Mr. Swapnil Vilas Patil<sup>1</sup>, Prof. Mangesh M. Ghonge<sup>2</sup>

 <sup>1</sup>PG Student, SPPU, Computer Engineering Department, SITRC, Nashik-422213, India.
<sup>2</sup>Assistant Professor, SPPU, Computer Engineering Department, SITRC, Nashik-422213, India.

> \* <u>swapnilp576p@gmail.com</u> \* <u>mangesh.ghonge@sitrc.org</u>

#### Abstract

Automated detection of street cracks is a crucial project. In transportation preservation for driving safety assurance and detection a crack manually is an exceptionally tangled and time excessive method. So with the advance of science and generation, automated structures with intelligence have been accustomed examine cracks instead of people. For crack detection and characterization image processing is used widely. But because of the inhomogeneity along the cracks, the inference of noise with the same texture and complexity of cracks, image processing remain challenging. In this paper, we focused on the system performance and the additional features. System which has crack detection accuracy issue, false detection of crack issue, efficiency issue are solved in this system. For better accuracy in detecting crack and increasing the performance of the system we used the random forest algorithm. This system help to detect and characterized the crack and it find out crack from noise also i.e. it neglect the noise better than existing system. Similarly, proposed method find out the length of the crack width and depth of the crack from image with the help of ground truth image.

Keywords: Crack Detection, Crack Characterization, Structured Tokens, Structured Learning, Crack Type Characterization and Mapping.

# 1. Introduction

A street crack is a form of structural harm. Maintaining roads in a great circumstance is crucial to safe driving and is an essential challenge of both state and local transportation Protection departments. One critical factor of this the mission is to monitor the degradation of road conditions, which is exertions in depth and requires domain expertise [1] [2] [3]. Governments have made an exceptional effort to reap the intention of constructing a top-notch road network [1]. As crack detection is major problem so if government wants the best road network for the country they need to be aware and focused on this crack detection issue, because it will help you to keep the maintenance of the road with the help of system.

The huge number of current literature on crack detection and characterization of road surface shows the growing interest in this research area [4] [5] [6] [13]. Conventional crack detection mainly relies on manual work that is laborconsuming, time Ingesting, obscure and dangerous. Some systems use automated algorithms for crack detection, but excessive success in terms of classification rate has now not been carried out because of lights conditions, numerous in street texture and different difficult environmental conditions. Therefore, its miles vital to endorse a form of speedy and effective technique to improve the efficiency of detection [7]. As the image processing technology improved, crack detection through the images is done using this technology. In last few years this issue get highlighted because of technology. Crack detection also done by automatic inspection where trending technology image processing is used. In order to take the images of structures need the high resolution camera. Because the accuracy of the result completely depend on the image quality and visual crack. Till now image processing techniques were introduced in literature are Morphological approach, Hough transform, Edge detection Dijkstra's algorithm, Neural Network, Statistical approach, Segmentation are the process that have been focused. Software's like image processing lab, Open CV and MATLAB Graphical User interface can be developed for easy monitoring. It also help real time inspection through which data can be extracted. In the starting way of using this technology researchers usually use threshold-based completely strategies to discover crack regions. It based on the idea that crack pixel on the image is darker than other pixel and this idea exactly used in the thresholding technique. When this technique is used in application the brightness feature of the image is always taken. But this technique fail to impress others researchers and not get that much popularity globally, because till date modern technique were introduced by other researchers. In terms of the modern-day techniques, most researchers attempt to suppress the inference of noises by way of way of incorporating abilities which include grey-level price the suggest and the usual deviation value. Crack detection is now should be done by the global view so researchers uses some of the global view techniques to suppress noise.



Copyright © 2018 Authors. This is an open access article distributed under the <u>Creative Commons Attribution License</u>, which permits unrestricted use, distribution, and reproduction in any medium, provided the original work is properly cited.

Some of the them are minimum Spanning Tree (mst) [6], Crack Fundamental element (cfe) [11], minimal path selection (mps), and so on. But this method also not that much capable to remove the complete noise. A probable clarification is that the used functions most effective more or less capture the gray-diploma statistics but a few unique characteristics of crack received be provided and applied properly. Except, neighborhood hooked up records is neglected by using gift techniques. In truth, structured tokens are used in system which also consist of the two histogram which show the characterized crack. To find out the crack from noise classification methods are used. It's hard to detect the crack when image has textured background. Proposed system has the real crack images and CrackForest dataset which help to detect the crack and also the width of the crack as well depth of it.

### 2. Literature Survey

In the scientific literature, the number of currently posted papers coping with the crack detection and crack kind characterization shows an increasing hobby in this vicinity.

Maximum existing assessment strategies additionally have a disadvantage, the paper proposes a novel salience-based evaluation method that is demonstrated greater steady to human perception. From the salience-rating and noisy-coefficient, we will find image auto-annotation is far from the human requirement [5].

Image preprocessing which includes binary segmentation, morphological operations and get rid of set of rules which do away with the isolate dots and vicinity. Normally, after the ones operations above, many gaps nonetheless exists inside the crack, the second one stage proposed a Novel algorithm to attach the ones wreck cracks. It needs to decide the kind of the crack because of the distinction in differing types [7].

Non-crack capacities recognition is proposed after which completed to veil regions of the photos with joints, fixed splits and white depict, that normally create false top notch split. A seedbased absolutely strategy is proposed to manage road split location, consolidating different directional non-least concealment (MDMNS) with a symmetry check [8].

The paper [12] provides a new methodology to come across and measure cracks the usage of handiest a single digicam. The proposed methodology permits for computerized crack size in civil systems.

Consistent with the technique, a sequence of photos is processed through the crack detection set of rules for you to come across the cracks. Along with the detected crack the set of rules gets photos as inputs and outputs a brand new image with crimson debris. Even no pavement picture databases are public to be had for crack detection and characterization assessment functions [10].

Forty non-split and forty crack focuses were assigned in every one of the fifty pictures and their directions were spared. A window around the element focuses was assigned and their pixel esteems as acquired from the cagey edge identifier was spared in coming about lines of nine parts each. With the photos obscured a moment set of highlight vectors was acquired, with the idea that false edges would be expelled. SVM calculation was authorized for straight, quadratic and RBF (Radial Basis Function) portions severally exploitation bioinformatics apparatus case in MATLAB. The last 500 perceptions were utilized in view of the approval data. [16].

Witkin presented the scale-space procedure which includes producing coarser determination pictures by convolving the underlying picture with a Gaussian bit. It is hard to get accurately the areas of the semantically significant edges at coarse scales. In this paper, we propose a substitution meaning of scale-space and present a class of calculations that appreciate it utilizing a dispersion strategy. The dissemination steady fluctuates spatially in such the least complex method for empowering intraregional smoothing in inclination to interregional smoothing. It's demonstrated that the no new maxima should be produced at coarse scales property of standard scale space is saved. Since the district limits in our approach remain sharp, we tend to secure a top-notch edge locator that with progress abuses world information [17].

#### 3. System Architecture/ System Overview

**Problem Statement**: Use of Image mining and image processing for detecting road cracks automatically and efficiently. Characterization of cracks is done based on couple of classification approaches which suppress noise and use complex topology inhomogeneity.

### 4. System Analysis

#### 4.1. Proposed System

In the proposed system, we have taken the feature set of the cracks images as a test data which is traditional crack set. Which help to extract the feature from the crack from multiple level, which gives the richer structured information. In the second part random forest algorithm is applied to the data set to exploit structured information, and crack detection can be obtained. Along with boosting algorithm we will applied that algorithm to data set and we will compare the result with random forest algorithm. To increase the efficiency and accuracy of the crack boosting algorithm is using classification algorithm (KNN, SVM, One-class SVM) is used to find out crack from noises effectively [15]. As all algorithm have better result in particular situation, so we cannot compare the algorithm for same situation.

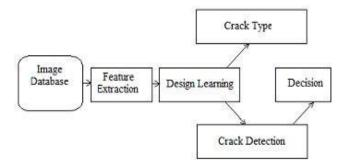


Fig. 1: Block Diagram of Proposed System

1) Crack Detection: Crack Detection Cracks are a crucial indicator reflecting the protection popularity of infrastructures. Researchers provide an automatic crack detection and type approach for subway tunnel protection monitoring. With the software of immoderate-velocity complementary metal-oxide-semiconductor (CMOS) business cameras, the tunnel floor may be captured and stored in digital photographs. In past years, examination of cracks has been done physically through cautious and expert overseers, a way this is subjective and hardly green. But, the awful lighting apparatuses conditions in the passages make it extreme for examiners to peer splits from a separation. Thus, growing a computerized break location and grouping approach is the unavoidable method to clear up the issue [1]. The works of art introduced in this undertaking to cure the issues with display day break recognition and class hones. To guarantee unnecessary recognition value, the caught burrow photographs should have the capacity to show breaks as bounty as achievable, hence the caught pictures must have appropriate resolutions. Many factors are liable for untimely longitudinal cracking in Portland cement concrete (PCC) pavements.

There can be ordinarily unsuitable advent practices, observed by means of the usage of an aggregate of heavy load repetition and lack of foundation useful resource due to heave as a result of frost motion and swelling soils. This study centered on distresses associated with incorrect manufacturing practices. The Colorado branch of transportation (CDOT) region 1 has been experiencing untimely distresses on a number of its concrete pavement normally inside the shape of longitudinal cracking. Because of its huge nature, the problem becomes offered to the materials Advisory Committee (MAC) for their input and comments.

The MAC advocated organizing an assignment pressure to investigate the causes of the longitudinal cracking and to endorse remedial measures. Personnel from cdot, the col-orado/wyoming chapter of the yankee concrete paving association (acpa), and the paving enterprise were invited to serve at the mission pressure [2].

A crack manually is an incredibly tangled and time severe method. With the advance of science and era, automatic sys-terms with intelligence were accustomed have a look at cracks in preference to human beings. Via workout the automated structures, the time ate up and so properly really worth for detection the cracks reduced and cracks unit detected with lots of accuracies. The right detections of minute cracks have enabled for the top fashion for very essential comes. Those computerized structures alternatives overcome manual

Mistakes presenting higher final results relatively. Varied algorithms are projected and developed at intervals the world of automatic systems; however, the projected rule improves the efficiency at intervals than the previously developed techniques [3].

2) Crack Characterization: The right detections of minute cracks have enabled for the top fashion for terribly essential comes. The ones automatic structures selections overcome manual mistakes offering higher final results noticeably. Varied algorithms are projected and developed at intervals the arena of automated systems, but the projected rule improves the overall performance at periods the detection of cracks than the previously developed techniques [4]. Even as the matter function and a short presentation of pavement ground photographs, we have a tendency to show a cutting-edge technique for automation of crack detection using a shape-based totally image retrieval photograph procedure method.

3) Structured Tokens: Token help to describe the crack regions of image patch. When small patches need to extract system have to calculate the standard deviation value and mean value which described the image token. For extracting the small patches and calculate the mean and standard deviation value on these patches to symbolize an image token used cutting-edge block-based techniques. I is an immovable picture with a coordinate with an arrangement of parallel pictures G speaking to the physically ordered split territory from scratches. We utilize 16 \* 16 sliding window x  $\varepsilon$  X from the first pictures to separate picture patches. x is picture fix as an inside pixel which contains a marked split edge, will be viewed as positive occasion and the other way around.  $v \in$ Y encodes the relating neighborhood picture explanation (split district or break free area), It demonstrates the nearby organized data of the first picture. These tokens cover diverse different split which isn't constrained to straight lines, corners, bends, and so forth. [13].

4) Feature Extraction: x is image patch extracted from the training images I and functions (mean and standard deviation values are used as functions.) are computed on x, and consider to be weak classifier inside the next step. For each one of a kind picture, two lattices are processed the mean grid mm with every square regular power and the standard deviation framework STDM with relating Standard deviation esteem STD. Every photograph fix yields a mean esteem and a 16 standard deviation frameworks.

5) Structured Learning: The organized data of nearby fixes put away in y which is set of tokens, and highlight which expounds such tokens are procured. To create powerful break locator we bunch these tokens by utilizing a random structured forests, stateof-the-art structured learning framework, boosting algorithm. To misuse the organized data and anticipate the division cover (token) of a given picture fix we utilized arbitrary organized woodland and boosting calculation for expanding pace and productivity. We can obtain the preliminary result of crack detection.

6) Crack Type Characterization and Mapping: After structured learning each image is get assigned to structured label y i.e. segmentation mask. Even we obtain preliminary result of crack detection, but because of the textured background a lot of noises are generated at the same time. According to sizes conventional thresholding method mark small region as noises. Cracks have a progression of novel auxiliary properties that vary from clamors. In view of this idea, we proposed a novel approach for split descriptor by utilizing a measurable element of the organized token in this area. Characterization of crack with arbiter topology descriptor consist two histogram. We can discriminate noises from cracks effectively by applying classification method like SVM.

#### 4.2. System Design

A system design contains a use case diagram which specifies user and system in diagrammatic representation of proposed system. In shows the relation and how the user and system are related to each other and their assignments. The admin and user are assigned their task according to the assignments between them and use cases.

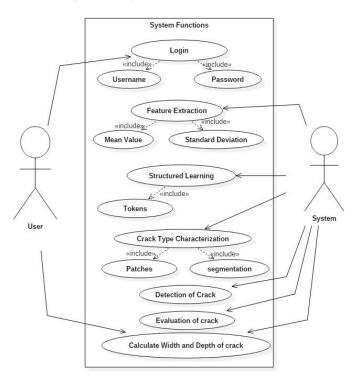


Fig. 2: Flow of the system

#### 4.3. Mathematical Model

The system could be mathematically represented as,

Input: - Annotated image database Output: - Evaluation of crack detection S = It holds the system parameter. Let S be a system, Such that S= {A, F, S, T, C, E  $| \phi_s \rangle$ Where,

 $\begin{array}{l} A \text{ represents set of annotated image database:} \\ A = \left\{ a_0..a_n \mid \varphi_a \right\} \\ F \text{ represents feature extraction:} \\ F = \left\{ f_0..f_n \mid \varphi_f \right\} \\ S \text{ represents structured learning:} \\ S = \left\{ s_0..s_n \mid \varphi_s \right\} \\ T \text{ represents type characterization:} \\ T = \left\{ t_0..t_n \mid \varphi_t \right\} \\ C \text{ represents Crack detection:} \\ C = \left\{ c_0..c_n \mid \varphi_c \right\} \\ E \text{ represents evaluation:} \\ E = \left\{ e_0..e_n \mid \varphi_e \right\} \end{array}$ 

O= Set of output crack labeled images data with width and depth O=  $\{e_1, e_2, e_3, e_4\}$ 

# 5. Performance Analysis

The size and capacity requirements are also important. Our system can be efficiently run on Intel core i3 system with minimum 4 GB RAM.

For calculating experimental result following dataset were used, For testing purpose static image dataset mutually available Online. At this current position many dataset available for crack detection. We have the CrackForest dataset for road crack detection which is available online.

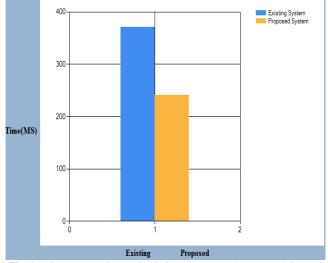
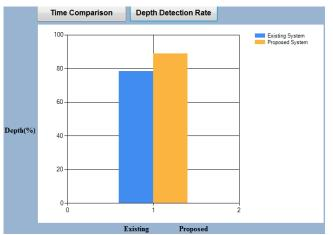


Fig A: Time comparison of existing system and Proposed System

Existing and proposed system tested on the images i.e. dataset and some of the real time images. The time difference between existing and proposed system is shown in the fig A. This is the time required to process the image and detect the crack from image and calculate the width and depth of the crack.



**Fig B:** comparison of depth detection rate in percentage In proposed system depth is calculated and the percentage rate of the system is compared and that is shown in fig B. Depth of the crack is calculated and it shown in system.

# 6. Conclusion

An assortment of methods presented in the field of location and portrayal of a break. There are diverse methodologies which help to check the strength of streets. The existing framework utilizes the CrackForest algorithm which is based on random forest algorithm. Our proposed method is faster and effective to detect the automatic road crack detection which suppress noises. It uses inherent structured information of cracks to learn the classes [14]. In research of crack detection there are so many techniques but they could not achieve precise detection which is required. The structured having hairline crack or cracks with bad contrast are not easy to identify and that lead the false result. Proposed method is reducing the issues in efficient manner. Proposed organized permit preparing the structure in a managed way from the little preparing set. Proposed system detecting the width of crack and depth of crack. In future we need to work on to improve the accuracy of width and depth of the crack.

#### Acknowledgement

I would sincerely like to thank our Professor Mangesh Ghonge, Department of Computer Engineering, SITRC, Nashik for his guidance, encouragement and the interest shown in this project by timely suggestions in this work. His expert suggestions and scholarly feedback had greatly enhanced the effectiveness of this work.

#### References

- Yong Shi, Limeng Cui, Automatic Road Crack Detection Using Random Structured Forests, IEEE Transactions on Intelligent Transportation System 2016, pp1524-9050.
- [2] Wenyu Zhang, Zhenjiang Zhang, Dapeng Qi and Yun Liu, Automatic Crack Detection and Classification for Subway Tunnel Safety Monitoring, Beijing Municipal Commission of Education, Beijing Jiaotong University, 3 Oct 2014.
- [3] Ahmad Ardani, Shamshad Hussain, Evaluation of Premature PCC Pavement Longitudinal Cracking, in Colorado, Colorado Department of Transportation, Proceedings of the 2003 Mid-Continent Transportation Research Symposium, Ames, Iowa, August 2003.
- [4] B. Hari Prasath, S. Karthikeyan, Computerized Highway Defects and Classification System, Sathyabama University, Chennai-600119. Ac-cepted on 12-03-2016.
- [5] Yong Ge1, Jishang Wei2, Xin Yang1, Xiuqing Wu1, Salience-based Evaluation Strategy for Image Annotation, in International Conference on Computational Intelligence and Security 2007 Pp381-385.

- [6] Rabih Amhaz1, 2, Sylvie Chambon2 Jerome Idier3, Vincent Baltazart1, A New Minimal Path Selection Algorithm For Automatic Crack Detection On Pavement Images, In ICIP 2014, pp 788-792.
- [7] Weiling Huang Weiling Huang, A Novel Road Crack Detection and Identification, School of Computer and Information Technology, Beijing Jiaotong University Beijing, China 10120467, pp 397-401.
- [8] Miguel Gaviln 1, David Balcones 1, Oscar Marcos 1, David F. Llorca 1, Miguel A. Sotelo 1, Adaptive Road Crack Detection System by Pavement Classification, in Sensors 2011,ISSN 1424-8220, Pp 9628-9658.
- [9] Rabih Amhaz, Sylvie Chambon, Jerome Idier, ember, IEEE, and Vincent Baltazart, Automatic Crack Detection on Two-Dimensional Pavement Images: An Algorithm Based on Minimal Path Selection, in ITITS 2016, Vol. 17, No. 10, Oct 2016, pp 2718-2730.
- [10] Henrique Oliveira1,2 and Paulo Lobato Correia1, CrackIT An Image Processing Toolbox For Crack Detection And Characterization, ICIP 2014, pp 798-802
- [11] Yichang (James) Tsai, Chenglong Jiang, and vaohua Wang, Implementation Of Automatic Crack Valuation Using Crack Fundamental Element, in ICIP 2014, pp 773-778.
- [12] Romulo Gonalves Lins and Sidney N. Givigi, Senior Member IEEE Automatic Crack Detection and measurement Based on Image Analysis, in IEEE Transactions On Instrumentation And Measurement, 2016, pp 1-8.
- [13] Lei Zhang, Fan Yang, Yimin Daniel Zhang, and Ying Julie Zhu, Road Crack Detection Using Deep Convolutional Neural Network, in ICIP 2016, pp 3708-3713.
- [14] Soji Koshy, 2 Radhakrishnan. B, Detection of Cracks Using Different Techniques: A Survey, in IJCSN International Journal of Computer Science and Network, Volume 5, Issue 1, February 2016, pp 121-127.
- [15] Henrique Oliveira, Member, IEEE, and Paulo Lobato Correia, Senior Member, IEEE, Automatic Road Crack Detection and Characterization, in IEEE Transactions on Intelligent Transportation System, Vol.14, no. 1, March 2013, pp 155-169.
- [16] Prateek Prasanna, Kristin Dana, "Computer Vision Based Crack Detection and Analysis", Rutgers University, New Jersey.2007.
- [17] Ppietro Perona, "Scale-Space and Edge Detection Using Anisotropic Diffusion", IEEE Transactions On Pattern Analysis And Machine Intelligence, VOL. 12. NO. 7. July 1990