

International Journal of Engineering & Technology

Website: www.sciencepubco.com/index.php/IJET

Research paper



Mobile Navigation in Emergency Environment Using Wireless Sensor Networks

Ms.R.Rajasaranyakumari¹, Mr.R.Karthikeyan², M.Bakyalakshmi³, R.Geethanjali⁴, K.Priyadharshini⁵

Assistant Professor^{1,2}, UG Scholar^{3, 4,5}

Department of Computer Science and Engineering^{1,2,3,4,5}

Vel Tech High Tech Dr.Rangarajan Dr.Sakunthala Engineering College, Avadi, Tamilnadu

*Corresponding author E-mail: rajasaranya@velhightech.com, karthikeyanr@velhightech.com, bakyamohan96@gmail.com, the set of the se

geethanjali1497@gmail.com, priyadharshini.rk27@gmail.com

Abstract:

WSN's are used with the ultimate objective of condition checking and are a trademark choice of the system to enable emergency to course services. Even though The course routes picked by the present technique guarantee productive course and gives perfect most secure route by using the min-max rule close by the quantification approaches ,however fails to identify the gathering .In the present structure we used an estimation called as SEND which does not revolve around the stop up at a particular zone however, in the proposed structure we use a computation called as CAN i.e blockage adaptable navigation, which bases on the congested locale by swarm recognizing and associates the person to move in an elective way where the hazard level is low and the A* figuring for briefest path. The proposed system moreover has the segment to show no less than two ways which improves the prosperity by empowering the customer to pick the most pleasing path .By coordinating customers following the dive edge of the hazard potential field , The CAN count can along these lines gain guaranteed ground of course and give perfect prosperity.

Keywords: Group sensing, A* algorithm, google API, optimal route, blockage flexible route.

1. Introduction

Benefitting from late advances in remote sensor mastermind (WSN) technologies, large-scale association of WSNs has ended up being reasonable and direct which anytime used to fill in as an inflexibly understood stage to interface with perpetual condition checking .Nowadays there is an example to meld WSNs into emergency course structures, which gives early and customized area of potential risks, for instance, geologic disasters et cetera., and investigating people to safe routes out while keeping them a long way from emergencies. In this adaptable circumstance, people are furnished with passing on contraptions like mobile phones that can talk with the sensors. Exactly when emergencies happen and convenient customers are gotten in the field, the sensor organize examines the emergencies and gives fundamental bearing information to the flexible customers, so the customers can be definitely guided to safe exits through all inclusive correspondences with sensors. The essential purpose of this wander is to when emergency happens, course benefits that guide people to exits while keeping them a long way from emergencies or fundamental condition by completing blockage flexible methodologies.

2. Existing System

At the point when crisis happens existing framework just spotlight on finding the most secure way for every individual, except they are not considering the clog amid the sensor trigger time. It is one of the real issues in this framework[1]. The elective way won't be appeared on a similar time while disregarding an indirect way incidentally supplanting piece of a course.

2.1. Problem Description

The issue definition for the Existing framework is

1. The legitimate route that for the clients has not been characterized.

2. The keen approach to maintain a strategic distance from the unsafe is to ascertain clog has not considered.

3. Quantifying the security of a way is equivalent to measuring the risk of a way isn't conceivable constantly.

4. After the crisis set off, the client don't locate the briefest leave way 100% rate proficiently as a result of obscure place.

3. Proposed System

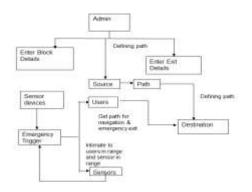
In this Mobile Environment, the clients are furnished with PDAs or advanced cells that can chat with the Sensors effectively.

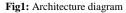
At the point when crisis happens, the WSN gives important data to clients, So that guided to move out of a dangerous territory through connection with sensors. Remote system sensor joined with a route calculation

could help securely control for the general population to get protected exit with maintaining a strategic distance from risky zone. We propose a plain route calculation for crisis circumstance. SEND use level set technique [2] to track the development of the exit and the limit of the perilous territory, with the goal that

individuals close-by the unsafe zone accomplish a mellow blockage at the cost of a slight reroute, while individuals removed from the threat maintain a strategic distance from pointless alternate routes[3]. Right off the bat, the route of people looks for a safe-basic way, other than parcel misfortune or vitality productivity which is the principal need as in bundle steering. Furthermore, human route expends considerably more time than conventional bundle directing procedure, because of the restricted development speed of individuals. Furthermore, which are basic for a quick departure, as they fundamentally center around finding the briefest/most secure way for every individual, while other imperfect (yet sheltered) ways are left unused all through a large portion of the clearing procedure.

4. Architecture Diagram





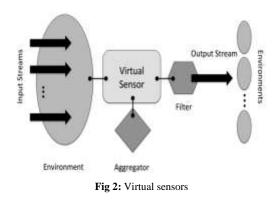
(I). Admin Process

The administrator ought to have the earlier learning about nature. The administrator will preprocess[4] the entire condition for the total route for the clients by including the square points of interest (Peter England, theater, and so forth...) and the leave, the concise depiction about the piece and exit. Also, administrator explore the client by pre processing the way [5] for source to the goal that the client ask.

In this framework design the underlying procedure is finished by the administrator.the manager characterizes the way for every single bock that is available in that specific association, this includes defining path for each and every possible direction from one block to every other block and also adding the exit points details in the organization.. This is put away in the database and changes can be made at whatever point required. The client can explore starting with one place then onto the next place inside the organization. This requires the client to enter the source and goal [6] area and the required most brief course from source to goal is given. Sensors are available in the association with the capacity to be naturally associated with the clients portable. At whatever point a crisis happens the clients get hinted by the sensors by getting a crisis trigger as a notice. At the point when the client taps on the warning he gets a route way to the closest leave point from his area. Furthermore the information base is furnished with the closest fire station's number and a crisis alarm is sent to the fire station determining the area of the episode.

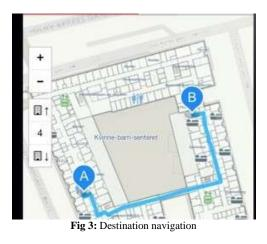
(II). Network Formation

In Network development we build the entire condition, where the earth performers are clients, sensors, and the brought together server. Where the sensors are scattered among the condition that sense the earth condition. Furthermore, the clients are with their handheld gadget that gets associated by the any of the sensor in nature in light of the scope of the sensor.



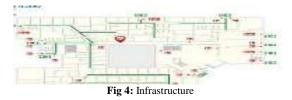
(III). Destination Navigation

In the event that the client is in need to get the specific way from the source to the goal. The client asks for the way with the goal that client should reach. The incorporated server checks with the client's source and goal and discover the way for the separate travel. What's more, explore the client in the guide level.



(IV). Emergency Navigation

The sensors sense the ecological conditions consistently, if the sensor sense the unusual esteems the sensor underwear to the clients that associated with the sensor and lingerie with the closeby sensors. Furthermore, the all sensor does likewise. What's more, the crisis goes to the entire condition. What's more, the client handheld gadget gets the route from the server that exit as the goal. What's more, the guide level route has been given to the client's handheld gadgets.



5. Algorithm

a). Algorithm for Finding Shortest Path:

A* is an educated pursuit calculation, or a best-first inquiry, implying that it tackles issues via seeking among every conceivable way to the arrangement (objective) for the one that brings about the littlest cost (slightest separation voyaged, briefest time, and so forth.), and among these ways it first considers the ones that seem to lead most rapidly to the arrangement. It is figured as far as weighted diagrams: beginning from a particular hub of a chart, it builds a tree of ways beginning from that hub, growing ways with extra special care, until the point when one of its ways closes at the foreordained objective hub.

At each iteration of its main loop, A^* needs to determine which of its partial paths to expand into one or more longer paths. It does so based on an estimate of the cost (total weight) still to go to the goal node. Specifically, A^* selects the path that minimizes f(n)=g(n)+h(n)

where *n* is the last node on the path, g(n) is the cost of the path from the start node to *n*, and h(n) is a heuristic that estimates the cost of the cheapest path from *n* to the goal. The heuristic is problem-specific. For the algorithm to find the actual shortest path, the heuristic function must be admissible, meaning that it never overestimates the actual cost to get to the nearest goal node.

Algorithm:

Insert the root node into the queue

While the queue is not empty

Dequeue the element with the highest priority

(If priorities are same, alphabetically smaller path is chosen) If the path is ending in the goal state, print the path and exit Else

Insert all the children of the dequeued element, with f(n) as the priority

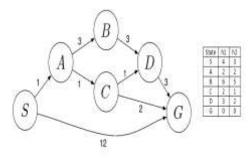


Fig 5: Finding Shortest Path

Initialization: { [S , 4] } Iteration1: { [S->A , 3] , [S->G , 12] } Iteration2: { [S->A->C , 4] , [S->A->B , 10] , [S->G , 12] } Iteration3: { [S->A->C->G , 4] , [S->A->C->D , 6] , [S->A->B , 10] , [S->G , 12] } Iteration4 gives the final output as S->A->C->G.

b). Google Api for Navigation

After the accomplishment of figured out mashups, for example, chicagocrime.org and housingmaps.com, Google propelled the Google Maps API in June 2005 to enable engineers to incorporate Google Maps [7][8] into their sites. It is a free administration, and as of now does not contain advertisements, but rather Google states in their terms of utilization that they maintain all authority to show promotions in the future.

By utilizing the Google Maps API, it is conceivable to insert Google Maps webpage into an outside site, on to which website particular information can be overlaid. Although at first just a JavaScript API, the Maps API was extended to incorporate an API for Adobe Flash applications (yet this has been deplored), an administration for recovering static guide pictures, and web administrations for performing geo coding, producing driving headings, and getting rise profiles. More than 1,000,000 sites utilize the Google Maps API, making it the most vigorously utilized web application improvement API. The Google Maps API [7][5]is free for business utilize, gave that the site on which it is being utilized is openly available and does not charge for get to, and isn't creating in excess of 25,000 guide gets to a day. Sites that don't meet these prerequisites can buy the Google Maps API for Business.

The accomplishment of the Google Maps API has generated various contending choices, including the HERE Maps API, Bing Maps Platform, Leaflet and Open Layers by means of self-hosting.

c). Quickened Hazard Potential Field Establishment:

As crisis route is a period basic application, we have to give careful consideration to the time devoured on way arranging. Concentrated strategies, for example, Gauss Seidel strategy can accelerate the joining; be that as it may, they can not work in a conveyed way and require a moderately prolonged stretch of time to gather all the sensor information to a sink. In view of the nearby data of every sensor hub, we consider to use the multi-venture forward expectation system to help the danger potential field setting up process.

6. Experimental Results

The user is connected to the system and the path details, block details are sent to the user's device from the system which acts as a server.

6.1. IP Address Registration



Fig 6.2: IP assignment

Enter the ip address of the system which acts as a server so that the user gets connected to the server.

6.2 Admin Login

a)Adding Block Details:



Fig 6.3: Adding bock details



Fig 6.4: Adding path and exit

The admin adds the details of the blocks and exits in the organization and defines path from one block to every other block

6.3 Creating Virtual Sensors and Users



Fig 6.5: Creating users and sensors

We are creating virtual sensors and virtual users and the mobile acts as another user. Each user gets connected to the nearest sensor node .

6.4 Emergency Trigger Alert to Nearest Fire Station



Fig 6.6: Emergency alert

An emergency trigger is sent to the nearest fire station in which the data is already fed into the database which is maintained [10].

6.5 Alert Notification



Fig 6.7: Notification Alert to User

The user receives a notification that an emergency has occurred in the organization and warns the user to get out of that place

5.6. Navigation to Nearest Exit Point



When the notification is clicked, the user gets a navigation map which shows two alternative paths from his current location to the nearest exit point

7. Conclusion and Future Work

To assist people in escaping from a hazardous (dangerous area) region quickly when an emergency occurs with guaranteed safety, while avoiding excessive congestions and unnecessary detours has been implemented using the environment map navigation.

This paper directs the first [11] take a shot at circumstance mindful crisis route by thinking about a more broad and down to earth issue, where crises of various risk levels and exits with various clearing abilities may coincide. We first show the circumstance mindful crisis route issue and formally define the security of a route way. We at that point propose a completely circulated calculation to give clients the most secure route ways, and in addition a quickened form that can significantly support up the speed of the route.

The two investigations and broad recreations in 2D and 3D situations [12]approve the adequacy of SEND. We are presently committing to leading a little scale framework model under more intricate situations. Later on, we might want to investigate displaying the danger speed with regards to crisis route. We additionally plan to collaborate with the neighborhood Fire Department to test our model, e.g., in the fire fighting works out, to give more confirmations on the genuine consequences for client wellbeing in genuine situations.

References

- [1] Wang, Jiliang, et al. "Sensor network navigation without locations." IEEE Transactions on Parallel and Distributed systems 24.7 (2013): 1436-1446.
- [2] Chen Wang, Member, IEEE, Hongzhi Lin, Rui Zhang, and Hongbo Jiang, Senior Member,"SEND: A Situation-Aware Emergency Navigation Algorithm with Sensor Networks ", IEEE Trans. Mobile Comput., vol. 10, no. 5, pp.APRIL2017.
- [3] Wang, Chen, Hongzhi Lin, and Hongbo Jiang. "CANS: Towards congestion-adaptive and small stretch emergency navigation with networks." IEEE wireless sensor Transactionon Mobile Computing 15.5 (2016): 1077-1089.
- [4] S.Bondorf, J. B. Schmitt, "Boosting sensor network calculus by thoroughly bounding cross-traffic", Proc. 34th IEEE Int. Conf. Comput. Commun., pp. 235-243, 2015.
- [5] C. Zhang, J. Luo, L. Xiang, F. Li, J. Lin, Y. He, "Harmonic quorum systems: Data management in 2D/3D wireless sensor networks with

holes", Proc. 9th Annu. IEEE Commun. Soc. Conf. Sensor Mesh Ad hoc Commun. Netw., pp. 1-9, 2012.

- [6] Y. Liu, X. Mao, Y. He, K. Liu, W. Gong, J. Wang, "CitySee: Not only a wireless sensor network", IEEE Netw., vol. 27, no. 5, pp. 42-47. Sep./Oct. 2013.
- [7] Xu, Enyang, Zhi Ding, and Soura Dasgupta. "Target tracking and mobile sensor navigation in wireless sensor networks." IEEE Transactions on mobile computing 12.1 (2013): 177-186.
- H. Lin, M. Lu, N. Milosavljevic, J. Gao, L. J. Guibas, "Composable [8] information gradients in wireless sensor networks", Proc. 7th IEEE/ACM Int. Conf. Inf. Process. Sensor Netw., pp. 121-132, 2008.
- Schouten, Theo E., and Egon L. Van den Broek. "Fast Exact [9] Euclidean Distance (FEED): A new class of adaptable distance transforms." IEEE transactions on pattern analysis and machine intelligence 36.11 (2014): 2159-2172.
- [10] Li,Feng,et al. "LBDP: Localized boundary detection and parametrization for 3-D sensor networks." IEEE/ACM Transactions on Networking 22.2 (2014): 567-579.
- [11] S. Lin et al., "Toward stable network performance in wireless sensor networks: A multilevel perspective", ACM Trans. Sensor Netw., vol. 11, no. 3, pp. 42:1-42:26, 2015.
- [12] B. N. Clark, C. J. Colbourn, D. S. Johnson, "Unit disk graphs", Discr. Math., vol. 86, no. 1, pp. 165-177, 1990.
- [13] [13] Braun, Adriana, Bardo EJ Bodmann, and Soraia R. Musse. "Simulating virtual crowds in emergency situations." Proceedings of the ACM symposium on Virtual reality software and technology. ACM, 2005.
- [14] Li, Mo, et al. "Sensor network na locations." INFOCOM 2009, IEEE. IEEE, 2009. navigation without
- [15] He, Liang, et al. "Evaluating service disciplines for on-demand mobile data collection in sensor networks." IEEE Transactions on *mobile computing* 13.4 (2014): 797-810. [16] Liu, Yunhao, et al. "CitySee: Not only a wireless sensor
- network." IEEE Network 27.5 (2013): 42-47.
- [17] Lin, Huijia, et al. "Composable information gradients inwireless sensor networks." Proceedings of the 7th international conference on Information processing in sensor networks. IEEE Computer Society, 2008.
- [18] X.Xu, X. Li, M. Song, "Efficient aggregation scheduling in multihop wireless sensor networks with SINR constraints", IEEE Trans. Mobile Comput., vol. 12, no. 12, pp. 2518-2528, Dec. 2013.
- [19] H. Sorensen, B. L. Shumpert, B. M. Vogt, "Planning for protective action decision making: Evacuate or shelter-in-place", J. Hazardous Mater., vol. 109, no. 1, pp. 1-11, 2004.
- [20] B.E.Saltzman, "Preparation and analysis of calibrated low concentrations of sixteen toxic gases", Anal. Chem., vol. 33, no. 8, pp. 1100-1112, 1961.